## Polling District Review Proposals and changes

#### **Bedfont**

**Current Arrangements:** 

Polling District	Polling Place	Current Electorate (Excl Postal Voters)
BDA	The Airport Church Revival Centre, 311 Hatton Road, TW14 9QX	1,157
BDB	St Mary's Church Hall, Hatton Road, TW14 8JR	2,857
BDC	The Southville Community Centre, Southville Road, TW14 8AP	2,833
BDD	Bedfont Library, Staines Road, TW14 8DB	1,841

#### Proposed Arrangements:

Polling District	Polling Place	Current Electorate (Excl Postal Voters)
BDA	The Airport Church Revival Centre, 311 Hatton Road, TW14 9QX	1,045
BDB	Bedfont Primary School, Hatton Road, TW14 9QZ	1,934
BDC	The Southville Community Centre, Southville Road, TW14 8AP	1,090
BDD	Bedfont Library, Staines Road, TW14 8DB	1,841
BDE	St Mary's Church Hall, Hatton Road, TW14 8JR	2,857

#### Comments:

Some voters in the BDC polling district currently have a walking distance of approximately 25 minutes (from the furthest point to the Southville Community Centre). This situation affects both sides of the polling district and could be a barrier to voting, especially for vulnerable groups like disabled and older citizens. To address this, a proposal is put forward to create a new polling district BDB specifically tailored to meet the needs of these voters.

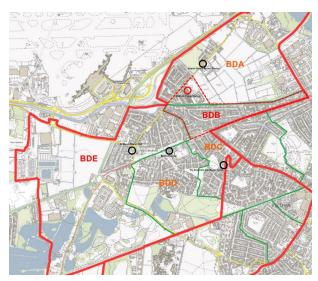
A site visit to Bedfont Primary School has been carried out and the school meets all requirements for a polling place. The school is accessible and well-connected by public transport. Importantly, the school has confirmed it would not need to close in order to accommodate polling, as a section would be cordoned off for voting. This proposed area would take an approximate 1800 electors from BDC and approximate 100 electors from BDA, with a boundary being drawn along Hatton Road around the school, through to just past Kingston Avenue and then along the Roman Road.

The new polling district is listed as BDB, whilst the previously listed BDB (St Mary's Church Hall) would become BDE.



#### Map of current arrangements:

Map of proposed arrangements:



## **Brentford East**

Current Arrangements:

Polling District	Polling Place	Current Electorate (Excl Postal Voters)
BEA	Clayponds Community Centre, Clayponds Gardens, W5 4RQ	1,007
BEB	The Musical Museum, 399 High Street, TW8 0DU	1,424
BEC	Mission Hall Community Centre, Mission Square, TW8 0SD	2,655

#### Comments:

No changes are proposed in Brentford East as the existing arrangements are acceptable.

## **Brentford West**

Current Arrangements:

Polling District	Polling Place	Current Electorate (Excl Postal Voters)
BWA	St. Faith`s Church, 122 Windmill Road, TW8 9NA	3,638
	RUAU, TWO 9NA	
BWB	Brentford Free Church, Boston	1,520
	Manor Road, TW8 8DW	

Comments:

No changes are proposed in Brentford West as the existing arrangements are acceptable.

## Cranford

Current Arrangements:

Polling District	Polling Place	Current Electorate (Excl Postal Voters)
CFA	Cranford Memorial Hall, 39 High Street, TW5 9RQ	2,092
CFB	Cranford Primary School, Berkeley Avenue, TW4 6LB	3,237
CFC	Hope Church, Good Shepherd Location, 360 Beavers Lane, TW4 6HJ	1,177
CFD	The Hub Community Centre, 103 Salisbury Road, TW4 8NW	2,413

#### Proposed Arrangements:

Polling District	Polling Place	Current Electorate (Excl Postal Voters)
CFA	Cranford Memorial Hall, 39 High Street, TW5 9RQ	2,092
CFB	Cranford Primary School, Berkeley Avenue, TW4 6LB	2,187
CFC	Mobile Unit at Aston Green, TW4 7QG	1,050
CFD	Hope Church, Good Shepherd Location, 360 Beavers Lane, TW4 6HJ	1,177
CFE	The Hub Community Centre, 103 Salisbury Road, TW4 8NW	2,413

#### Comments:

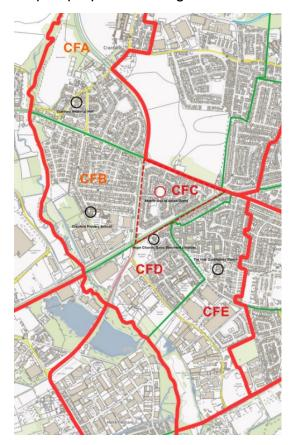
Some voters in the CFB polling district currently have a walking distance of approximately 20 minutes (from the furthest point to Cranford Primary School)

The creation of polling district CFE aims to enhance voting accessibility for local residents. Specifically, this change may benefit older and disabled electors who may find it challenging to reach distant polling places and crossing a main road. By creating a new polling district, we can ensure that voting facilities are more conveniently located for these residents. It is recommended a new polling district is created, with the boundary drawn along the Great South West Road, all of this new district would be taken from CFB. This is subject to Hounslow Highways conducting a feasibility site visit.

As part of these changes, the current polling district CFC will become CFD, whilst CFD will become CFE. CFC will operate as the new polling district.

# 

Map of proposed arrangements:



Map of current arrangements:

## **Chiswick Gunnersbury**

Current Arrangements:

Polling District	Polling Place	Current Electorate (Excl Postal Voters)
CGA	Gunnersbury Triangle Sports & Social Club, Triangle Way, Rear of Princes Avenue, W3 8LN	1,274
CGB	Age Concern Chiswick, The Old Folks Friendship Club, Oxford Road North, W4 4DN	804
CGC	The Main Hall, Chiswick Town Hall, Heathfield Terrace, W4 4JE	3,877
CGD	Chiswick Christian Centre, Fraser Street, Chiswick, W4 2DA	1,535

#### Proposed Arrangements:

Polling District	Polling Place	Current Electorate (Excl Postal Voters)
CGA	Gunnersbury Triangle Sports & Social Club, Triangle Way, Rear of Princes Avenue, W3 8LN	1,274
CGB	Age Concern Chiswick, The Old Folks Friendship Club, Oxford Road North, W4 4DN	804
CGC	Gunnersbury Baptist Church, Wellesley Road, Chiswick, London, W4 4BE	1,612
CGD	The Main Hall, Chiswick Town Hall, Heathfield Terrace, W4 4JE	2,265
CGE	Chiswick Christian Centre, Fraser Street, Chiswick, W4 2DA	1,535

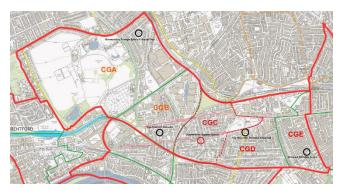
## Comments:

Before 2019, some electors in polling district CGD used to vote at Gunnersbury Baptist Church. However, due to extensive building renovations, the church became unavailable as a polling place. As a result, these electors were redirected to vote at Chiswick Town Hall. Now, with the completion of renovation works at Gunnersbury Baptist Church, the venue is once again available as a polling place for future elections.

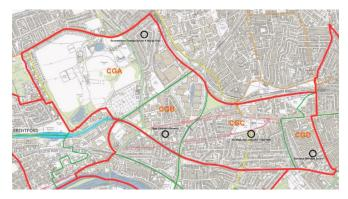
A site vits has been carried out, confirming the Church meets all accessibility requirements.

In addition to this, the former CGC would become CGD and the former CGD would become CGE.

Map of current arrangements:



Map of proposed arrangements:



## Chiswick Homefields

Current Arrangements:

Polling District	Polling Place	Current Electorate (Excl Postal Voters)
СНА	Seventh Day Adventist Church Chiswick, Stamford Brook Road, W6 0XW	2,474
СНВ	Buttercups Lodge, Chiswick Lane, W4 2AT	2,118
СНС	Dukes Meadow Community Centre, Alexandra Gardens, W4 2RY	3,914
CHD	St Joseph`s Catholic Church, 1 Bolton Road, W4 3TE	1,084

## Comments:

No changes are proposed in Chiswick Homefields Ward as the existing arrangements are acceptable.

## **Chiswick Riverside**

Current Arrangements:

Polling District	Polling Place	Current Electorate (Excl Postal Voters)
CRA	Brentford Fountain Leisure Centre, 658 Chiswick High Road, TW8 0HJ	1,540
CRB	Strand on the Green Infant & Nursery School, Thames Road, W4 3NX	1,224
CRC	Grove Park Primary School, Nightingale Close, W4 3JN	1,636
CRD	St Michael's Church, Elmwood Road, W4 3DY	1,901

#### Comments:

No changes are proposed in Chiswick Riverside as the existing arrangements are acceptable.

#### Feltham North

Current Arrangements:

Polling District	Polling Place	Current Electorate (Excl Postal Voters)
FNA	Calvary Free Grace Baptist Church, 258 - 260 Bedfont Lane, TW14 9NU	1,766
FNB	Feltham Assembly Hall, Hounslow Road, TW14 9DN	3,545
FNC	Passer Court Community Centre, 149E Sparrow Farm Drive, TW14 0DJ	1,945

Comments:

No changes are proposed in Feltham North as the existing arrangements are acceptable.

## Feltham West

Current Arrangements:

Polling District	Polling Place	Current Electorate (Excl Postal Voters)
FWA	Oak Hill Academy West London, Ashford Road, TW13 4QP	3,981
FWB	Bedfont Lane Community Centre, Proctors Close, TW14 9NB	2,117
FWC	Feltham Evangelical Church Hall, Manor Lane, TW13 4JQ	1,493
FWD	Creche Room, Belvedere Resource Centre, Belvedere House, TW13 4DH	1,850

#### Comments:

No changes are proposed in Feltham West as the existing arrangements are acceptable.

## Hounslow Central

Current Arrangements:

Polling District	Polling Place	Current Electorate (Excl Postal Voters)
HCA	Alexandra Primary School, Denbigh Road, TW3 4DU	2,279
НСВ	Maswell Park Church, Heath Road, TW3 2NN	2,272
HCC	Hounslow Youth Centre, Kingsley Road, TW3 1QA	2,017

## Comments:

No changes are proposed in Hounslow Central as the existing arrangements are acceptable.

## Hounslow East

Current Arrangements:

Polling District	Polling Place	Current Electorate (Excl Postal Voters)
HEA	Hounslow Youth Centre, Kingsley Road, TW3 1QA	1,374
HEB	Spring Grove Primary School, Star Road, TW7 4HB	2,152
HEC	Hounslow Town Primary School, School Road, Hounslow, TW3 1QZ	1,867

Comments:

Given the relatively high electorate in the HEB polling district, we welcome suggestions for alternative venues within the same polling district.

#### Hounslow Heath

Current Arrangements:

Polling District	Polling Place	Current Electorate (Excl Postal Voters)
ННА	Wellington Day Centre, 292 Staines Road, TW4 5BA	3,158
ННВ	Alf Chandler Centre, Benson Close, Hounslow, TW3 3QX	1,443
ННС	St. Stephen`s Church Hall, Parkside Road, TW3 2BP	2,037
HHD	Grove Road Primary School, Cromwell Road, Hounslow, TW3 3QQ	2,600

Comments:

No changes are recommended in Hounslow Heath and the current arrangements are acceptable.

#### Hanworth Park

Current Arrangements:

Polling District	Polling Place	Current Electorate (Excl Postal Voters)
HPA	The River Room, Cardinal Road School, Hanworth Road, TW13 5AB	2,204
HPB	Feltham Sea Cadets, 2 Poplar Way, TW13 7AB	2,790
HPC	Feltham Rugby Club, The Air Park, Park Road, TW13 6PP	1,195

Comments:

It is not possible to convert Feltham Sea Cadets into a double station due to its limited size. Despite our efforts, we have been unable to identify a suitable polling place to replace Feltham Sea Cadets or identify an additional location. However, any suggestions of polling places within the same polling district would be welcomed.

#### Hounslow South

Current Arrangements:

Polling District	Polling Place	Current Electorate (Excl Postal Voters)
HSA	St. Mary the Virgin Church, Paget Lane, TW7 6ED	1,792
HSB	Chatsworth Primary School, Heath Road, TW3 2NW	4,196
HSC	Whitton Tennis Club, Kneller Gardens, TW7 7NP	1,470
HSD	R.O.W.E. Community Centre, Unwin Road, TW7 6HX	1,185

Comments:

No changes are proposed in Hounslow South as the existing arrangements are acceptable.

## Hanworth Village

Current Arrangements:

Polling District	Polling Place	Current Electorate (Excl Postal Voters)
HVA	Woodlawn Hall, All Saints Church, Woodlawn Drive, TW13 5HX	2,036
HVB	Crane Park Children`s Centre, Norman Avenue, TW13 5LN	2,446
HVC	Oriel Academy West London, Hounslow Road, TW13 6QQ	1,758
HVD	St Richard`s Church, 35 Forge Lane, TW13 6UN	1,496
HVE	The Social Club Hanworth, Cross Road, TW13 6QW	1,751

#### Comments:

It is recommended that HVB be converted into a double station, we have been informed that Crane Park Children's Centre is able to accommodate this.

## Hounslow West

Current Arrangements:

Polling District	Polling Place	Current Electorate (Excl Postal Voters)
HWA	Hounslow Heath School, Martindale Road, TW4 7HE	1,696
HWB	St Michael & St Martin RC School, Belgrave Road, TW4 7BY	2,331
HWC	St. Michael`s Parish Hall, 94 Bath Road, TW3 3EH	3,635
HWD	Hounslow Heath School, Martindale Road, TW4 7HE	1,772

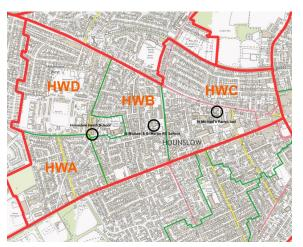
Proposed Arrangements:

Polling District	Polling Place	Current Electorate (Excl Postal Voters)
HWA	Hounslow Heath School, Martindale Road, TW4 7HE	1,696
HWB	Hounslow Heath School, Martindale Road, TW4 7HE	1,772
HWC	St Michael & St Martin RC School, Belgrave Road, TW4 7BY	2,331
HWD	St. Michael`s Parish Hall, 94 Bath Road, TW3 3EH	3,635

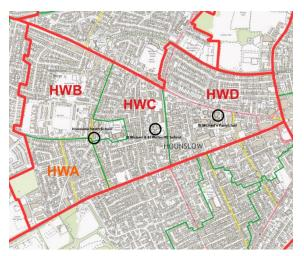
Comments:

The only change to be made in Hounslow West is to change the polling district codes as below: HWD becomes HWB, HWB becomes HWC and HWC becomes HWD.

Map of current arrangements:



Map of proposed arrangements:



## Heston East

Current Arrangements:

Polling District	Polling Place	Current Electorate (Excl Postal Voters)
НХА	Norwood Green Junior School, Thorncliffe Road, UB2 5RN	1,250
НХВ	Heston Farm Community Centre, Ferraro Close, TW5 0UP	1,534
HXC	Heston Methodist Church Hall, 104- 110 Heston Road, TW5 0QP	1,881
HXD	Lampton Children`s Centre, Neville Close, TW3 4JG	2,036

Comments:

Note: Polling district HXA forms part of the Brentford & Isleworth constituency and polling district HZA forms part of the Feltham & Heston constituency. Electors from both polling districts vote at Norwood Green Junior School. This can sometimes cause confusion amongst electors resulting in electors placing their ballot papers into the incorrect ballot box – causing cross-contamination of ballot papers.

No changes are proposed to polling district HXA as no suitable alternative venues have been identified.

## Heston Central

**Current Arrangements:** 

Polling District	Polling Place	Current Electorate (Excl Postal Voters)
HYA	Heston Village Hall, New Heston Road, TW5 0LW	2,034
НҮВ	Edison Primary School, 207-211 Vicarage Farm Road, TW5 0AQ	3,329
HYC	Hounslow West Evangelical Church Hall, 22 Vicarage Farm Road, TW3 4NW	2,785

Comments:

No changes are proposed in Heston Central as the existing arrangements are acceptable.

## Heston West

Current Arrangements:

Polling District	Polling Place	Current Electorate (Excl Postal Voters)
HZA	Norwood Green Junior School, Thorncliffe Road, UB2 5RN	1,886
HZB	Heston Community Centre, Vicarage Farm Road, TW5 0EE	1,377
HZC	Brabazon Community Centre, 106 Brabazon Road, TW5 9LT	2,481
HZD	Mobile Unit, The Green, Near 63 Burns Way, TW5 9BD	1,588
HZE	Convent Way Community Centre, Convent Way, UB2 5UG	1,317

## Comments:

Note: Polling district HZA forms part of the Feltham & Heston constituency and polling district HXA forms part of the Brentford & Isleworth constituency. Electors from both polling districts vote at Norwood Green Junior School. This can sometimes cause confusion amongst electors resulting in electors placing their ballot papers into the incorrect ballot box – causing cross-contamination of ballot papers.

No changes are proposed to HZA as no suitable alternative venues have been identified.

#### <u>Isleworth</u>

Current Arrangements:

Polling District	Polling Place	Current Electorate (Excl Postal Voters)
ISA	St. Bridgets Church Hall, 112 Twickenham Road, TW7 6DL	3,071
ISB	The Bridgelink Centre, Summerwood Road, TW7 7QR	2,985
ISC	St. John`s Centre, 80 St. John`s Road, TW7 6RU	2,086

## Comments:

No changes are proposed in Isleworth as the existing arrangements are acceptable.

## **Osterley & Spring Grove**

Current Arrangements:

Polling District	Polling Place	Current Electorate (Excl Postal Voters)
OSA	Osterley Library, St. Mary`s Crescent, TW7 4NB	1,831
OSB	St. Francis Community Hall, 865 Great West Road, TW7 5PD	2,437
OSC	Centenary Hall, St Mary`s Church, Osterley Road, TW7 4PW	2,294
OSD	St Vincent De Paul Church, 2 Witham Road, TW7 4AJ	2,259

Comments:

It is not possible to convert St Vincent De Paul Church into a double station due to its limited size. Despite our efforts, we have been unable to identify a suitable polling place to replace St Vincent De Paul Church or identify an additional location. However, any suggestions of polling places within the same polling district would be welcomed.

## Syon & Brentford Lock

Current Arrangements:

Polling District	Polling Place	Current Electorate (Excl Postal Voters)
SBA	The Smallberry Green Primary School, Turnpike Way, TW7 5BF	2,481
SBB	Sri Datta Yoga Centre/ Hanuman Hindu Temple, 51 Beech Avenue, TW8 8NQ	1,479
SBC	Digital Dock Brentford, 205 High Street, TW8 0AH	1,764
SBD	Residents Clubroom, Augustus Close, Brentford Dock, TW8 8QE	667
SBE	Sri Datta Yoga Centre/ Hanuman Hindu Temple, 51 Beech Avenue, TW8 8NQ	886

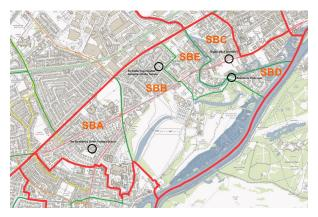
Proposed Arrangements:

Polling District	Polling Place	Current Electorate (Excl Postal Voters)
SBA	The Smallberry Green Primary School, Turnpike Way, TW7 5BF	2,481
SBB	Sri Datta Yoga Centre/ Hanuman Hindu Temple, 51 Beech Avenue, TW8 8NQ	2,365
SBC	Digital Dock Brentford, 205 High Street, TW8 0AH	1,764
SBD	Residents Clubroom, Augustus Close, Brentford Dock, TW8 8QE	667

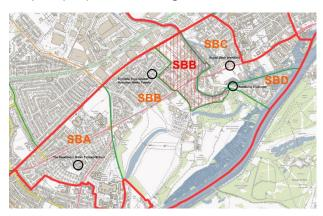
Comments:

The proposal aims to merge polling districts SBB and SBE for administrative efficiency. Currently, there is an uneven distribution of voters across these districts. By merging them into one, we can achieve a more balanced distribution of electors across a double polling station. This change will alleviate the burden on a single polling station that currently handles a higher turnout.

Map of current arrangements:



Map of proposed arrangements:



#### Please note:

All polling places can have multiple polling stations located within them. If a polling place has a particularly high electorate, it is likely this is already operating as a double station or has potential to do so, unless it has been specified in the comments.